

# India Meteorological Department (Ministry of Earth Sciences)

# HOURLY UPDATE ON CYCLONIC STORM 'ASANI'

### **BULLETIN NO. 04**

DATE: 11-05-2022 TIME OF ISSUE: 1430 HRS IST


DATE/TIME (IST) OF OBSERVATION	BASED ON 11-05-2022 (1330 HRS IST)				
LOCATION LATITUDE/LONGITUDE	THE CYCLONIC STORM 'ASANI' (PRONOUNCED AS 'Asani') LAY CENTRED AT 1330 HRS IST OF THE 11 <sup>th</sup> MAY, 2022 OVER WESTCENTRAL BAY OF BENGAL NEAR LATITUDE 16.15°N AND LONGITUDE 81.6°E, ABOUT 50 KM EAST OF MACHILIPATNAM, 30 KM SOUTH-SOUTHWEST OF NARSAPUR.				
CURRENT INTENSITY NEAR CENTRE	70-80 KMPH GUSTING TO 90 KMPH				
PAST MOVEMENT	MOVED NORTHEASTWARDS WITH A SPEED OF ABOUT 10 KMPH DURING PAST 03 HOURS.				
FORECAST MOVEMENT	TO MOVE NORTH-NORTHEASTWARDS ALONG NARSAPUR, YANAM, KAKINADA, TUNI & VISAKHAPATNAM COASTS TILL EVENING OF TODAY AND EMERGE INTO WESTCENTRAL BAY OF BENGAL OFF NORTH ANDHRA PRADESH COAST BY TODAY NIGHT.				
FORECAST INTENSITY	<ul> <li>CYCLONIC STORM ASANI LIKELY TO WEAKEN INTO A DEEP DEPRESSION BY NIGHT AND INTO A DEPRESSION BY 12TH MAY MORNING.</li> <li>GALE WIND SPEED REACHING 70-80 KMPH GUSTING TO 90 KMPH IS PREVAILING AROUND THE SYSTEM CENTER OVER WESTCENTRAL BAY OF BENGAL. IT WOULD GRADUALLY DECREASE BECOMING 65-75 KMPH GUSTING TO 85 KMPH BY TODAY AFTERNOON OVER THE SAME REGION. FURTHER, IT WOULD DECREASE TO 45-55 KMPH GUSTING TO 65 KMPH OVER WESTCENTRAL BAY OF BENGAL ON 12<sup>TH</sup> MAY MORNING.</li> </ul>				
FORECAST WIND ALONG THE COAST	<ul> <li>GALE WIND SPEED REACHING 70-80 KMPH GUSTING TO 90 KMPH LIKELY TO PREVAIL ALONG &amp; OFF KRISHNA, EAST &amp; WEST GODAVARI, YANAM OF PUDUCHERRY UT AND VISAKHAPATNAM DISTRICTS AND 50-60 KMPH GUSTING TO 70 KMPH ALONG &amp; OFF ADJOINING DISTRICTS OF COASTAL ANDHRA PRADESH DURING FORENOON TO AFTERNOON OF TODAY. IT WOULD THEN DECREASE GRADUALLY TO 45-55 KMPH GUSTING TO 65 KMPH OVER THE SAME REGION BY 12<sup>TH</sup> MAY MORNING.</li> <li>SQUALLY WIND SPEED REACHING 40-50 KMPH GUSTING TO 60 KMPH IS LIKELY TO CONTINUE ALONG &amp; OFF ODISHA AND WEST BENGAL COASTS ON 11<sup>TH</sup> TO 12<sup>TH</sup> MAY</li> </ul>				

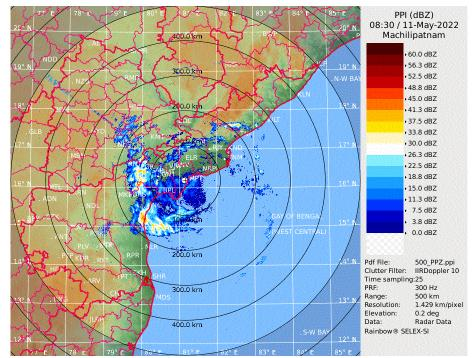
FORECAST RAINFALL	11 <sup>th</sup> May: Light to Moderate Rainfall at Most Places with Heavy to Very Heavy Rainfall at a few Places with Isolated Extremely Heavy Falls is Likely over coastal andhra Pradesh and Heavy Rainfall at Isolated Places is Likely over south coastal odisha.  12 <sup>th</sup> May: Light to Moderate Rainfall Likely at Many Places over coastal andhra Pradesh, coastal areas of odisha and West Bengal and Heavy Rainfall at Isolated Places over coastal andhra Pradesh.
FORECAST STORM SURGE	STORM SURGE OF HEIGHT ABOUT 0.5 M ABOVE ASTRONOMICAL TIDE IS LIKELY TO INUNDATE LOW LYING AREAS OF KRISHNA, EAST & WEST GODAVARI DISTRICTS OF ANDHRA PRADESH AND YANAM OF UT OF PUDUCHERRY

SAT : INSAT-3D IMG IMG\_TIR1\_TEMP 10.8 um 11-05-2022/(0800 to 0826) GMT 11-05-2022/(1330 to 1356) IST



L1C Mercator

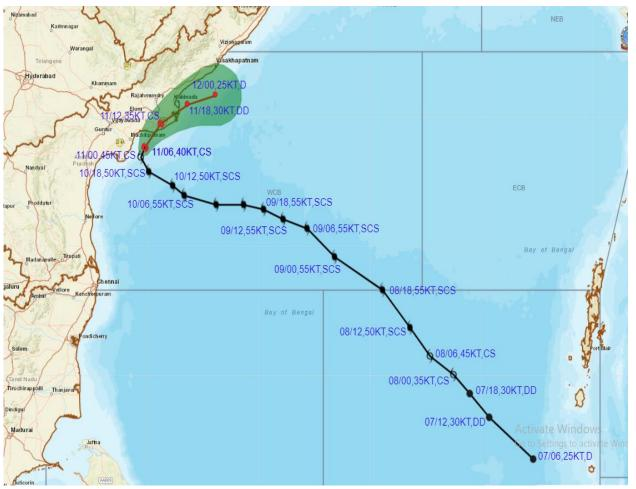




Reflectivity imagery from Doppler weather RADAR Vishakhapatnam based on 1300 hrs IST of 11<sup>th</sup> May 2022.



# FORECAST TRACK AND INTENSITY OF CYCLONIC STORM 'ASANI' ALONGWITH CONE OF **UNCERTAINTY OVER WESTCENTRAL BAY OF BENGAL BASED ON 0600 UTC OF 11<sup>TH</sup> MAY 2022**



DATE/TIME IN UTC IST=UTC + 0530

L: LOW PRESSURE AREA

WML: WELL MARKED LOW PRESSURE AREA

D: DEPRESSION (17-27 KT) DD: DEEP DEPRESSION (28-33 KT) CS: CYCLONIC STORM (34-47 KT)

SCS: SEVERE CYCLONIC STORM (48-63KT) VSCS: VERY SEVERE CYCLONIC STORM (64-89 KT)

ESCS: EXTREMELY SEVERE CYCLONIC STORM (90-119 KT)

Sucs: SUPER CYCLONIC STORM (2 120 KT)

LESS THAN 34 KT 34-47 KT ≥ 48 KT OBSERVED TRACK FORECAST TRACK CONE OF UNCERTAINTY

Forecast distance (km) and direction of the centre from nearest 5 coastal stations								
Forecast Date and Time	Lead Period	Lat	Lon	Station 1	Station 2	Station 3	Station 4	Station 5
11.05.22/0600	0	16.0	81.5	MACHILIPATNAM/ FRANCHPET (44,ESE)	NARSAPUR (53,SSW)	NIDADAVOLE (93,S)	VIJAYAWADA /GANNAVARAM (96,SE)	VIJAYAWADA (111,ESE)
11.05.22/1200	6	16.5	81.9	NARSAPUR (23,ENE)	NIDADAVOLE (50,SE)	KAKINADA (61,SW)	MACHILIPATNAM/ FRANCHPET (87,ENE)	TUNI (117,SW)
11.05.22/1800	12	16.9	82.6	KAKINADA (39,E)	TUNI (50,S)	NIDADAVOLE (109,E)	NARSAPUR (109,ENE)	VISHAKHAPATNAM (117,SW)
12.05.22/0000	18	17.1	83.3	VISHAKHAPATNAM (69,S)	TUNI (84,ESE)	KAKINADA (115,E)	KALINGAPATAM (163,SSW)	NIDADAVOLE (185,E)

N : NORTH NNE : NORTH-NORTHEAST NE : NORTHEAST ENE : EAST-NORTHEAST E : EAST ESE : EAST-SOUTHEAST SE : SOUTHEAST SSE : SOUTH-SOUTHEAST S : SOUTH SSW : SOUTH-SOUTHWEST SW : SOUTHWEST WSW : WEST-SOUTHWEST W : WEST

WNW: WEST-NORTHWEST NW: NORTHWEST NNW: NORTH-NORTHWEST



FORECAST TRACK AND INTENSITY ALONGWITH QUADRANT WIND DISTRIBUTION CYCLONIC STORM 'ASANI' OVER WESTCENTRAL BAY OF BENGAL BASED ON 0600 UTC OF 11<sup>TH</sup> MAY 2022



DATE/TIME IN UTC IST=UTC + 0530

L: LOW PRESSURE AREA

WML: WELL MARKED LOW PRESSURE AREA

D: DEPRESSION (17-27 KT)

DD: DEEP DEPRESSION (28-33 KT) CS: CYCLONIC STORM (34-47 KT)

SCS: SEVERE CYCLONIC STORM (48-63KT)

VSCS: VERY SEVERE CYCLONIC STORM (64-89 KT)

ESCS: EXTREMELY SEVERE CYCLONIC STORM (90-119 KT)

Sucs: SUPER CYCLONIC STORM (≥ 120 KT)

LESS THAN 34 KT

9 34-47 KT

≥ 48 KT

OBSERVED TRACK
FORECAST TRACK

CONE OF UNCERTAINTY

AREA OF MAXIMUM SUSTAINED WIND SPEED:

28-33 KT (52-61 KMPH)

34.49 KT (62.91 KMPH) 50.63 KT (92.117 KMPH)

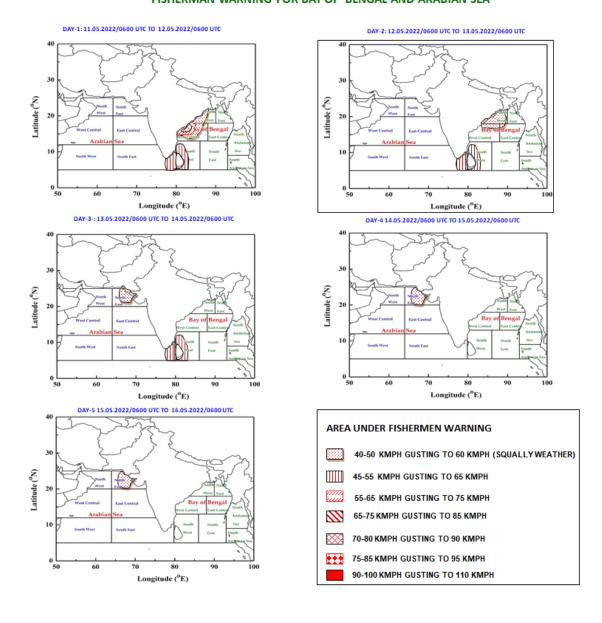
≥ 64 KT (≥118 KMPH)

#### IMPACT OVER THE SEA

MSW (knot/kmph)	Impact	Action
28-33 (52-61)	Very rough seas	Total suspension of fishing operations
34-49 (62-91)	High to very high seas	Total suspension of fishing operations
50-63 (92-117)	Very high seas	Total suspension of fishing operations
≥ 64 (≥118)	Phenomenal	Total suspension of fishing operations

# **FISHERMEN WARNING GRAPHICS**

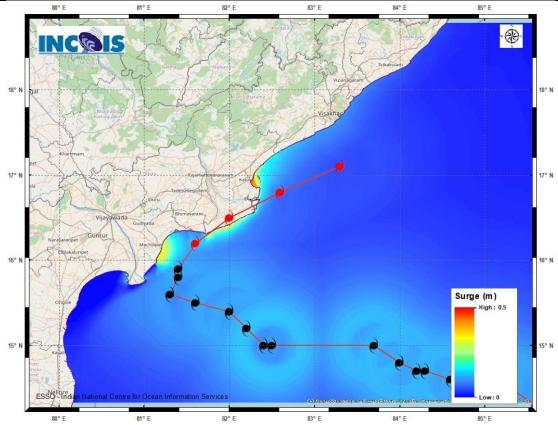
# INDIA METEOROLOGICAL DEPARTMENT FISHERMAN WARNING FOR BAY OF BENGAL AND ARABIAN SEA



#### **STORM SURGE HEIGHT INFORMATION:**

\* The below listed surge heights are over and above astronomical tide.

MANDAL/TALUK	DISTRICT	STATE / UNION TERRITO RY	NEAREST PLACEOF HABITATIO N	STORM SURGE (m)	EXPECTED INUNDATION EXTENT (km)
Kakinada	East Godavari	Andhra Pradesh	P. Mallavaram	0.2-0.5	Upto 0.11
Machilipatnam	Krishna	Andhra Pradesh	Pedapatnam	0.2-0.5	Upto 0.12
Razole	East Godavari	Andhra Pradesh	Bendamurulanka	0.3-0.4	Upto 0.19
Mummidivaram	East Godavari	Andhra Pradesh	Katrenikona	0.2-0.3	Nil
Yanam	Yanam	Puducherry	Yanam	0.2-0.3	Upto 0.11



Storm surge graphics from INCOIS for the current system (03B/2022)

Expected Maximum Storm Surge \* 0.5 m near Kakinada, East Godavari, Andhra Pradesh and 0.5 m near Machilipatnam, Krishna District, Andhra Pradesh.